
PORT OF WEIPA

# ▶ APPENDIX **D**

**EPBC** Act protected matters report



## Appendix D Protected Matters Search Tool Results



# **EPBC Act Protected Matters Report**

This report provides general guidance on matters of national environmental significance and other matters protected by the EPBC Act in the area you have selected.

Information on the coverage of this report and qualifications on data supporting this report are contained in the caveat at the end of the report.

Information is available about <u>Environment Assessments</u> and the EPBC Act including significance guidelines, forms and application process details.

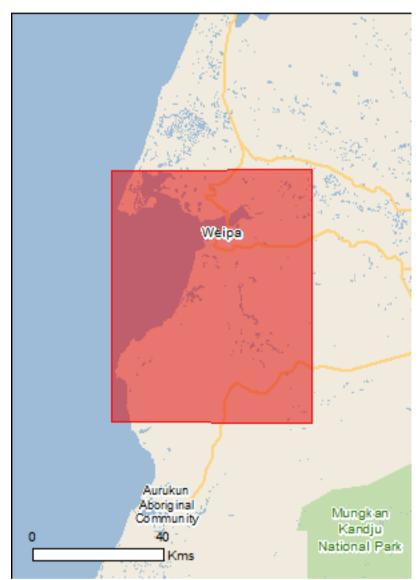
Report created: 25/11/19 14:30:10

Summary Details

Matters of NES
Other Matters Protected by the EPBC Act
Extra Information

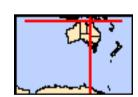
Caveat

<u>Acknowledgements</u>



This map may contain data which are ©Commonwealth of Australia (Geoscience Australia), ©PSMA 2010

Coordinates
Buffer: 50.0Km



# **Summary**

#### Matters of National Environmental Significance

This part of the report summarises the matters of national environmental significance that may occur in, or may relate to, the area you nominated. Further information is available in the detail part of the report, which can be accessed by scrolling or following the links below. If you are proposing to undertake an activity that may have a significant impact on one or more matters of national environmental significance then you should consider the <u>Administrative Guidelines on Significance</u>.

World Heritage Properties:	None
National Heritage Places:	None
Wetlands of International Importance:	None
Great Barrier Reef Marine Park:	None
Commonwealth Marine Area:	1
Listed Threatened Ecological Communities:	None
Listed Threatened Species:	42
Listed Migratory Species:	53

## Other Matters Protected by the EPBC Act

This part of the report summarises other matters protected under the Act that may relate to the area you nominated. Approval may be required for a proposed activity that significantly affects the environment on Commonwealth land, when the action is outside the Commonwealth land, or the environment anywhere when the action is taken on Commonwealth land. Approval may also be required for the Commonwealth or Commonwealth agencies proposing to take an action that is likely to have a significant impact on the environment anywhere.

The EPBC Act protects the environment on Commonwealth land, the environment from the actions taken on Commonwealth land, and the environment from actions taken by Commonwealth agencies. As heritage values of a place are part of the 'environment', these aspects of the EPBC Act protect the Commonwealth Heritage values of a Commonwealth Heritage place. Information on the new heritage laws can be found at http://www.environment.gov.au/heritage

A <u>permit</u> may be required for activities in or on a Commonwealth area that may affect a member of a listed threatened species or ecological community, a member of a listed migratory species, whales and other cetaceans, or a member of a listed marine species.

Commonwealth Land:	1
Commonwealth Heritage Places:	None
Listed Marine Species:	95
Whales and Other Cetaceans:	13
Critical Habitats:	None
Commonwealth Reserves Terrestrial:	None
Australian Marine Parks:	None

#### **Extra Information**

This part of the report provides information that may also be relevant to the area you have nominated.

State and Territory Reserves:	7
Regional Forest Agreements:	None
Invasive Species:	15
Nationally Important Wetlands:	5
Key Ecological Features (Marine)	1

## **Details**

## Matters of National Environmental Significance

#### Commonwealth Marine Area

#### [Resource Information]

Approval is required for a proposed activity that is located within the Commonwealth Marine Area which has, will have, or is likely to have a significant impact on the environment. Approval may be required for a proposed action taken outside the Commonwealth Marine Area but which has, may have or is likely to have a significant impact on the environment in the Commonwealth Marine Area. Generally the Commonwealth Marine Area stretches from three nautical miles to two hundred nautical miles from the coast.

#### Name

**EEZ** and Territorial Sea

## Marine Regions [Resource Information]

If you are planning to undertake action in an area in or close to the Commonwealth Marine Area, and a marine bioregional plan has been prepared for the Commonwealth Marine Area in that area, the marine bioregional plan may inform your decision as to whether to refer your proposed action under the EPBC Act.

#### Name

#### **North**

Listed Threatened Species		[ Resource Information ]
Name	Status	Type of Presence
Birds		
Calidris canutus Red Knot, Knot [855]	Endangered	Species or species habitat known to occur within area
Calidris ferruginea Curlew Sandpiper [856]	Critically Endangered	Species or species habitat known to occur within area
Erythrotriorchis radiatus Red Goshawk [942]	Vulnerable	Species or species habitat known to occur within area
<u>Limosa lapponica baueri</u> Bar-tailed Godwit (baueri), Western Alaskan Bar-tailed Godwit [86380]	Vulnerable	Species or species habitat may occur within area
<u>Limosa Iapponica menzbieri</u> Northern Siberian Bar-tailed Godwit, Bar-tailed Godwit (menzbieri) [86432]	Critically Endangered	Species or species habitat may occur within area
Neochmia phaeton evangelinae Crimson Finch (white-bellied) [64443]	Endangered	Species or species habitat known to occur within area
Numenius madagascariensis Eastern Curlew, Far Eastern Curlew [847]	Critically Endangered	Species or species habitat known to occur within area
Probosciger aterrimus macgillivrayi Palm Cockatoo (Australian) [67033]	Vulnerable	Species or species habitat known to occur within area
Rostratula australis Australian Painted Snipe [77037]	Endangered	Species or species habitat may occur within

Name	Status	Type of Presence
		area
Tyto novaehollandiae kimberli  Mankari Ovel (northogra) 1999 491	Mada analala	
Masked Owl (northern) [26048]	Vulnerable	Species or species habitat likely to occur within area
		miery to occur minim and
Mammals  Delegan entere herealie		
Balaenoptera borealis Soi Whala [34]	Vulnerable	Species or species habitat
Sei Whale [34]	vuirierable	Species or species habitat may occur within area
		,
Balaenoptera musculus	Co don govo d	Consider or openies hebitat
Blue Whale [36]	Endangered	Species or species habitat may occur within area
		may cood main area
Balaenoptera physalus		
Fin Whale [37]	Vulnerable	Species or species habitat may occur within area
		may occur within area
<u>Dasyurus hallucatus</u>		
Northern Quoll, Digul [Gogo-Yimidir], Wijingadda	Endangered	Species or species habitat
[Dambimangari], Wiminji [Martu] [331]		likely to occur within area
Macroderma gigas		
Ghost Bat [174]	Vulnerable	Species or species habitat
		likely to occur within area
Mesembriomys gouldii rattoides		
Black-footed Tree-rat (north Queensland), Shaggy	Vulnerable	Species or species habitat
Rabbit-rat [87620]		known to occur within area
Pteropus conspicillatus		
Spectacled Flying-fox [185]	Endangered	Species or species habitat
		may occur within area
Rhinolophus robertsi		
Large-eared Horseshoe Bat, Greater Large-eared	Vulnerable	Species or species habitat
Horseshoe Bat [87639]		likely to occur within area
Saccolaimus saccolaimus nudicluniatus		
Bare-rumped Sheath-tailed Bat, Bare-rumped	Vulnerable	Species or species habitat
Sheathtail Bat [66889]		likely to occur within area
Xeromys myoides		
Water Mouse, False Water Rat, Yirrkoo [66]	Vulnerable	Species or species habitat
rrater medee, rater reat, rankee [ee]	v dinior dibre	may occur within area
Plants		
Acriopsis emarginata		
Pale Chandelier Orchid [83928]	Vulnerable	Species or species habitat
		may occur within area
Cajanus mareebensis		
[8635]	Endangered	Species or species habitat
	<b>C</b>	may occur within area
Calophyllum bicolor		
[11371]	Vulnerable	Species or species habitat
		known to occur within area
Conobaculum carronii		
Cepobaculum carronii an orchid [78700]	Vulnerable	Species or species habitat
	Vaniorabio	likely to occur within area
Dondrohium himibbum		
Dendrobium bigibbum Cooktown Orchid [10306]	Vulnerable	Species or species habitat
Cooktown Ordina [10300]	vuillerable	known to occur within area
Dendrobium johannis Chapelete Tag Tree Orobid (12595)	Vulnorable	Species or species habitat
Chocolate Tea Tree Orchid [13585]	Vulnerable	Species or species habitat known to occur within area
Solanum dunalianum	Violes and I-1-	Ongolog an arrant
[13819]	Vulnerable	Species or species

Name	Status	Type of Presence
		habitat likely to occur within area
Vappodes phalaenopsis Cooktown Orchid [78894]	Vulnerable	Species or species habitat known to occur within area
Xylopia monosperma a shrub [82030]	Endangered	Species or species habitat known to occur within area
Reptiles		
Caretta caretta	Codon soud	Duo adina likakata aasuu
Loggerhead Turtle [1763] <u>Chelonia mydas</u>	Endangered	Breeding likely to occur within area
Green Turtle [1765]	Vulnerable	Breeding known to occur within area
<u>Dermochelys coriacea</u> Leatherback Turtle, Leathery Turtle, Luth [1768]	Endangered	Breeding likely to occur
Egernia rugosa		within area
Yakka Skink [1420]	Vulnerable	Species or species habitat likely to occur within area
Eretmochelys imbricata Hawksbill Turtle [1766]	Vulnerable	Breeding known to occur within area
Lepidochelys olivacea Olive Ridley Turtle, Pacific Ridley Turtle [1767]	Endangered	Breeding known to occur within area
Natator depressus Flatback Turtle [59257]	Vulnerable	Breeding known to occur within area
Sharks		
Carcharodon carcharias	\/lm a rable	Charies an anasias habitat
White Shark, Great White Shark [64470]	Vulnerable	Species or species habitat may occur within area
Glyphis glyphis Speartooth Shark [82453]	Critically Endangered	Species or species habitat known to occur within area
Pristis clavata		
Dwarf Sawfish, Queensland Sawfish [68447]	Vulnerable	Species or species habitat known to occur within area
Pristis pristis Freshwater Sawfish, Largetooth Sawfish, River	Vulnerable	Species or species habitat known to occur within area
Sawfish, Leichhardt's Sawfish, Northern Sawfish [60756] <a href="Pristis zijsron">Pristis zijsron</a>		known to occur within area
Green Sawfish, Dindagubba, Narrowsnout Sawfish [68442]	Vulnerable	Species or species habitat known to occur within area
Rhincodon typus		
Whale Shark [66680]	Vulnerable	Species or species habitat may occur within area
Listed Migratory Species		[ Resource Information ]
* Species is listed under a different scientific name on Name	the EPBC Act - Threatened Threatened	d Species list.  Type of Presence
Migratory Marine Birds	imeateneu	Type of Fresence
Anous stolidus		
Common Noddy [825]		Species or species habitat known to occur within area
Apus pacificus		
Fork-tailed Swift [678]		Species or species habitat likely to occur within area

Name	Threatened	Type of Presence
Calonectris leucomelas		
Streaked Shearwater [1077]		Species or species habitat
		likely to occur within area
Fregata ariel		
Lesser Frigatebird, Least Frigatebird [1012]		Species or species habitat
		known to occur within area
Encode a la company		
Fregata minor  Crost Frigatobird, Crostor Frigatobird [1012]		Chasias ar anasias habitat
Great Frigatebird, Greater Frigatebird [1013]		Species or species habitat known to occur within area
		movii to occur maini area
Sternula albifrons		
Little Tern [82849]		Species or species habitat
		may occur within area
Migratory Marine Species		
Anoxypristis cuspidata		
Narrow Sawfish, Knifetooth Sawfish [68448]		Species or species habitat
		known to occur within area
Balaenoptera borealis		
Sei Whale [34]	Vulnerable	Species or species habitat
• •		may occur within area
Deleganantore edeni		
Balaenoptera edeni Bryde's Whale [35]		Species or species habitat
Dryde's Whale [55]		may occur within area
Balaenoptera musculus		
Blue Whale [36]	Endangered	Species or species habitat
		may occur within area
Balaenoptera physalus		
Fin Whale [37]	Vulnerable	Species or species habitat
		may occur within area
Carcharodon carcharias		
White Shark, Great White Shark [64470]	Vulnerable	Species or species habitat
		may occur within area
Caretta caretta		
Loggerhead Turtle [1763]	Endangered	Breeding likely to occur
	· ·	within area
Chelonia mydas		
Green Turtle [1765]	Vulnerable	Breeding known to occur within area
Crocodylus porosus		within area
Salt-water Crocodile, Estuarine Crocodile [1774]		Species or species habitat
		likely to occur within area
Dermochelys coriacea		
Leatherback Turtle, Leathery Turtle, Luth [1768]	Endangered	Breeding likely to occur
	· ·	within area
<u>Dugong dugon</u>		
Dugong [28]		Species or species habitat known to occur within area
		MIGWIT TO OCCUP WITHIN AIRA
Eretmochelys imbricata		
Hawksbill Turtle [1766]	Vulnerable	Breeding known to occur
<u>Isurus paucus</u>		within area
Longfin Mako [82947]		Species or species habitat
O [2— ]		likely to occur within area
The metal and the attention of the second se		
Lepidochelys olivacea Oliva Pidlov Turtla, Pacific Pidlov Turtla [1767]	Endangered	Brooding known to accur
Olive Ridley Turtle, Pacific Ridley Turtle [1767]	Endangered	Breeding known to occur within area
Manta alfredi		
Reef Manta Ray, Coastal Manta Ray, Inshore Manta		Species or species habitat
Ray, Prince Alfred's Ray, Resident Manta Ray [84994]		may occur within area

Name	Threatened	Type of Presence
Manta birostris		•
Giant Manta Ray, Chevron Manta Ray, Pacific Manta Ray, Pelagic Manta Ray, Oceanic Manta Ray [84995]		Species or species habitat may occur within area
Natator depressus		
Flatback Turtle [59257]	Vulnerable	Breeding known to occur within area
Orcaella heinsohni		
Australian Snubfin Dolphin [81322]		Species or species habitat known to occur within area
Orcinus orca		
Killer Whale, Orca [46]		Species or species habitat may occur within area
Pristis clavata		
Dwarf Sawfish, Queensland Sawfish [68447]	Vulnerable	Species or species habitat known to occur within area
Pristis pristis		
Freshwater Sawfish, Largetooth Sawfish, River Sawfish, Leichhardt's Sawfish, Northern Sawfish [60756]  Pristis zijsron	Vulnerable	Species or species habitat known to occur within area
Green Sawfish, Dindagubba, Narrowsnout Sawfish	Vulnerable	Species or species habitat
[68442]	Valiforable	known to occur within area
Rhincodon typus	Moderno Isla	On a size an an a size babitat
Whale Shark [66680]	Vulnerable	Species or species habitat may occur within area
Sousa chinensis		
Indo-Pacific Humpback Dolphin [50]		Species or species habitat known to occur within area
Migratory Terrestrial Species		
Cecropis daurica		
Red-rumped Swallow [80610]		Species or species habitat may occur within area
<u>Cuculus optatus</u>		
Oriental Cuckoo, Horsfield's Cuckoo [86651]		Species or species habitat known to occur within area
Hirundo rustica		
Barn Swallow [662]		Species or species habitat may occur within area
Monarcha melanopsis		
Black-faced Monarch [609]		Species or species habitat known to occur within area
Monarcha trivirgatus		
Spectacled Monarch [610]		Species or species habitat known to occur within area
Myiagra cyanoleuca		
Satin Flycatcher [612]		Species or species habitat known to occur within area
Rhipidura rufifrons		
Rufous Fantail [592]		Species or species habitat known to occur within area
Migratory Wetlands Species		
Actitis hypoleucos		
Common Sandpiper [59309]		Species or species habitat known to occur within area
Calidris acuminata		
Sharp-tailed Sandpiper [874]		Species or species habitat known to occur within area

Name	Threatened	Type of Presence
Calidris canutus Red Knot, Knot [855]	Endangered	Species or species habitat known to occur within area
Calidris ferruginea Curlew Sandpiper [856]	Critically Endangered	Species or species habitat known to occur within area
Calidris melanotos Pectoral Sandpiper [858]		Species or species habitat may occur within area
Gallinago hardwickii Latham's Snipe, Japanese Snipe [863]		Roosting may occur within area
Gallinago megala Swinhoe's Snipe [864]		Roosting likely to occur within area
Gallinago stenura Pin-tailed Snipe [841]		Roosting likely to occur within area
Glareola maldivarum Oriental Pratincole [840]		Species or species habitat may occur within area
Limosa Iapponica Bar-tailed Godwit [844]		Species or species habitat known to occur within area
Numenius madagascariensis Eastern Curlew, Far Eastern Curlew [847]	Critically Endangered	Species or species habitat known to occur within area
Numenius minutus Little Curlew, Little Whimbrel [848]		Roosting likely to occur within area
Numenius phaeopus Whimbrel [849]		Roosting known to occur within area
Pandion haliaetus Osprey [952]		Breeding known to occur within area
Tringa nebularia Common Greenshank, Greenshank [832]		Species or species habitat likely to occur within area
Tringa stagnatilis  Marsh Sandpiper, Little Greenshank [833]		Roosting known to occur within area

# Other Matters Protected by the EPBC Act

## Commonwealth Land [Resource Information]

The Commonwealth area listed below may indicate the presence of Commonwealth land in this vicinity. Due to the unreliability of the data source, all proposals should be checked as to whether it impacts on a Commonwealth area, before making a definitive decision. Contact the State or Territory government land department for further information.

#### Name

Defence - SCHERGER - RAAF BASE

Listed Marine Species		[ Resource Information ]
* Species is listed under a different scient	entific name on the EPBC Act - Threate	ened Species list.
Name	Threatened	Type of Presence
Birds		
Actitis hypoleucos		
Common Sandpiper [59309]		Species or species habitat known to occur within area

Name	Threatened	Type of Presence
Anous stolidus		
Common Noddy [825]		Species or species habitat known to occur within area
Anseranas semipalmata		
Magpie Goose [978]		Species or species habitat may occur within area
Apus pacificus		
Fork-tailed Swift [678]		Species or species habitat likely to occur within area
Ardea alba		
Great Egret, White Egret [59541]		Species or species habitat known to occur within area
Ardea ibis		
Cattle Egret [59542]		Species or species habitat may occur within area
Calidris acuminata		
Sharp-tailed Sandpiper [874]		Species or species habitat known to occur within area
<u>Calidris canutus</u>		
Red Knot, Knot [855]	Endangered	Species or species habitat known to occur within area
Calidris ferruginea		
Curlew Sandpiper [856]	Critically Endangered	Species or species habitat known to occur within area
<u>Calidris melanotos</u>		
Pectoral Sandpiper [858]		Species or species habitat may occur within area
Calonectris leucomelas		
Streaked Shearwater [1077]		Species or species habitat likely to occur within area
Chrysococcyx osculans		
Black-eared Cuckoo [705]		Species or species habitat known to occur within area
Fregata ariel		
Lesser Frigatebird, Least Frigatebird [1012]		Species or species habitat known to occur within area
Fregata minor		
Great Frigatebird, Greater Frigatebird [1013]		Species or species habitat known to occur within area
Gallinago hardwickii Latham's Snipe, Japanese Snipe [863]		Roosting may occur within area
Gallinago megala		
Swinhoe's Snipe [864] <u>Gallinago stenura</u>		Roosting likely to occur within area
Pin-tailed Snipe [841]		Roosting likely to occur within area
Glareola maldivarum Oriental Pratincole [840]		Species or species habitat may occur within area
Haliaeetus leucogaster White-bellied Sea-Eagle [943]		Species or species habitat known to occur within area
Himantopus himantopus		
Pied Stilt, Black-winged Stilt [870]		Roosting known to occur within area

Name	Threatened	Type of Presence
Hirundo daurica		
Red-rumped Swallow [59480]		Species or species habitat may occur within area
Hirundo rustica		
Barn Swallow [662]		Species or species habitat may occur within area
Limosa lapponica		
Bar-tailed Godwit [844]		Species or species habitat known to occur within area
Merops ornatus		
Rainbow Bee-eater [670]		Species or species habitat may occur within area
Monarcha melanopsis		
Black-faced Monarch [609]		Species or species habitat known to occur within area
Monarcha trivirgatus		
Spectacled Monarch [610]		Species or species habitat known to occur within area
Myiagra cyanoleuca		
Satin Flycatcher [612]		Species or species habitat known to occur within area
Numenius madagascariensis		
Eastern Curlew, Far Eastern Curlew [847]	Critically Endangered	Species or species habitat known to occur within area
Numenius minutus		
Little Curlew, Little Whimbrel [848]		Roosting likely to occur
Numenius phaeopus		within area
Whimbrel [849]		Roosting known to occur within area
Pandion haliaetus		Duna dia a lua accesta a a acces
Osprey [952] <u>Rhipidura rufifrons</u>		Breeding known to occur within area
Rufous Fantail [592]		Species or species habitat known to occur within area
Rostratula benghalensis (sensu lato)		
Painted Snipe [889]	Endangered*	Species or species habitat may occur within area
Sterna albifrons		
Little Tern [813]		Species or species habitat may occur within area
Tringa nebularia		
Common Greenshank, Greenshank [832]		Species or species habitat likely to occur within area
Tringa stagnatilis		
Marsh Sandpiper, Little Greenshank [833]  Fish		Roosting known to occur within area
Acentronura tentaculata		
Shortpouch Pygmy Pipehorse [66187]		Species or species habitat may occur within area
Campichthys tricarinatus		
Three-keel Pipefish [66192]		Species or species habitat may occur within area
Choeroichthys brachysoma		
Pacific Short-bodied Pipefish, Short-bodied Pipefish [66194]		Species or species habitat may occur within area

Name	Threatened	Type of Presence
Choeroichthys suillus		
Pig-snouted Pipefish [66198]		Species or species habitat may occur within area
Corythoichthys amplexus		
Fijian Banded Pipefish, Brown-banded Pipefish [66199]		Species or species habitat may occur within area
Corythoichthys flavofasciatus		
Reticulate Pipefish, Yellow-banded Pipefish, Network Pipefish [66200]		Species or species habitat may occur within area
Corythoichthys intestinalis		
Australian Messmate Pipefish, Banded Pipefish [66202]		Species or species habitat may occur within area
Corythoichthys ocellatus		
Orange-spotted Pipefish, Ocellated Pipefish [66203]		Species or species habitat may occur within area
Corythoichthys schultzi		
Schultz's Pipefish [66205]		Species or species habitat may occur within area
Cosmocampus maxweberi		
Maxweber's Pipefish [66209]		Species or species habitat may occur within area
Doryrhamphus dactyliophorus		
Banded Pipefish, Ringed Pipefish [66210]		Species or species habitat may occur within area
Doryrhamphus excisus		
Bluestripe Pipefish, Indian Blue-stripe Pipefish, Pacific Blue-stripe Pipefish [66211]		Species or species habitat may occur within area
Doryrhamphus janssi		
Cleaner Pipefish, Janss' Pipefish [66212]		Species or species habitat may occur within area
Festucalex cinctus		
Girdled Pipefish [66214]		Species or species habitat may occur within area
Halicampus brocki		
Brock's Pipefish [66219]		Species or species habitat may occur within area
Halicampus dunckeri		
Red-hair Pipefish, Duncker's Pipefish [66220]		Species or species habitat may occur within area
Halicampus grayi		
Mud Pipefish, Gray's Pipefish [66221]		Species or species habitat may occur within area
Halicampus spinirostris		
Spiny-snout Pipefish [66225]		Species or species habitat may occur within area
Haliichthys taeniophorus		
Ribboned Pipehorse, Ribboned Seadragon [66226]		Species or species habitat may occur within area
Hippichthys cyanospilos		
Blue-speckled Pipefish, Blue-spotted Pipefish [66228]		Species or species habitat may occur within area
Hippichthys penicillus		
Beady Pipefish, Steep-nosed Pipefish [66231]		Species or species habitat may occur within area

Name	Threatened	Type of Presence
Hippocampus angustus		
Western Spiny Seahorse, Narrow-bellied Seahorse [66234]		Species or species habitat may occur within area
Hippocampus histrix		
Spiny Seahorse, Thorny Seahorse [66236]		Species or species habitat may occur within area
Hippocampus kuda		
Spotted Seahorse, Yellow Seahorse [66237]		Species or species habitat may occur within area
Hippocampus planifrons		
Flat-face Seahorse [66238]		Species or species habitat may occur within area
Hippocampus spinosissimus		
Hedgehog Seahorse [66239]		Species or species habitat may occur within area
Hippocampus trimaculatus		
Three-spot Seahorse, Low-crowned Seahorse, Flat-faced Seahorse [66720]		Species or species habitat may occur within area
Micrognathus brevirostris		
thorntail Pipefish, Thorn-tailed Pipefish [66254]		Species or species habitat may occur within area
Solegnathus hardwickii		
Pallid Pipehorse, Hardwick's Pipehorse [66272]		Species or species habitat may occur within area
Solenostomus cyanopterus		
Robust Ghostpipefish, Blue-finned Ghost Pipefish, [66183]		Species or species habitat may occur within area
Syngnathoides biaculeatus		
Double-end Pipehorse, Double-ended Pipehorse, Alligator Pipefish [66279]		Species or species habitat may occur within area
Trachyrhamphus bicoarctatus		
Bentstick Pipefish, Bend Stick Pipefish, Short-tailed Pipefish [66280]		Species or species habitat may occur within area
Trachyrhamphus longirostris		
Straightstick Pipefish, Long-nosed Pipefish, Straight Stick Pipefish [66281]		Species or species habitat may occur within area
Mammals		
<u>Dugong dugon</u>		
Dugong [28]		Species or species habitat known to occur within area
Reptiles		
Acalyptophis peronii		
Horned Seasnake [1114]		Species or species habitat may occur within area
Aipysurus duboisii		
Dubois' Seasnake [1116]		Species or species habitat may occur within area
Aipysurus eydouxii		
Spine-tailed Seasnake [1117]		Species or species habitat may occur within area
Aipysurus laevis		
Olive Seasnake [1120]		Species or species habitat may occur within area
Astrotia stokesii		
Stokes' Seasnake [1122]		Species or species habitat may occur within

Name	Threatened	Type of Presence
		area
Caretta caretta  Loggerhead Turtle [1763]	Endangered	Breeding likely to occur within area
Chelonia mydas Green Turtle [1765]	Vulnerable	Breeding known to occur within area
Crocodylus johnstoni Freshwater Crocodile, Johnston's Crocodile, Johnston's River Crocodile [1773]		Species or species habitat may occur within area
Crocodylus porosus Salt-water Crocodile, Estuarine Crocodile [1774]		Species or species habitat likely to occur within area
Dermochelys coriacea Leatherback Turtle, Leathery Turtle, Luth [1768]	Endangered	Breeding likely to occur within area
Disteira kingii Spectacled Seasnake [1123]		Species or species habitat may occur within area
<u>Disteira major</u> Olive-headed Seasnake [1124]		Species or species habitat may occur within area
Enhydrina schistosa Beaked Seasnake [1126]		Species or species habitat may occur within area
Eretmochelys imbricata Hawksbill Turtle [1766]	Vulnerable	Breeding known to occur within area
Hydrelaps darwiniensis Black-ringed Seasnake [1100]		Species or species habitat may occur within area
Hydrophis atriceps Black-headed Seasnake [1101]		Species or species habitat may occur within area
Hydrophis elegans Elegant Seasnake [1104]		Species or species habitat may occur within area
Hydrophis inornatus Plain Seasnake [1107]		Species or species habitat may occur within area
Hydrophis mcdowelli null [25926]		Species or species habitat may occur within area
Hydrophis ornatus Spotted Seasnake, Ornate Reef Seasnake [1111]		Species or species habitat may occur within area
Hydrophis pacificus Large-headed Seasnake, Pacific Seasnake [1112]		Species or species habitat may occur within area
Lapemis hardwickii Spine-bellied Seasnake [1113]		Species or species habitat may occur within area
Lepidochelys olivacea Olive Ridley Turtle, Pacific Ridley Turtle [1767]	Endangered	Breeding known to occur within area
Natator depressus Flatback Turtle [59257]	Vulnerable	Breeding known to occur within area
Pelamis platurus Yellow-bellied Seasnake [1091]		Species or species

Name	Threatened	Type of Presence
		habitat may occur within area
Whales and other Cetaceans		[ Resource Information ]
Name	Status	Type of Presence
Mammals		
Balaenoptera borealis Sei Whale [34]	Vulnerable	Species or species habitat may occur within area
Balaenoptera edeni Bryde's Whale [35]		Species or species habitat may occur within area
Balaenoptera musculus Blue Whale [36]	Endangered	Species or species habitat may occur within area
Balaenoptera physalus Fin Whale [37]	Vulnerable	Species or species habitat may occur within area
<u>Delphinus delphis</u> Common Dophin, Short-beaked Common Dolphin [60]		Species or species habitat may occur within area
Grampus griseus Risso's Dolphin, Grampus [64]		Species or species habitat may occur within area
Orcaella brevirostris Irrawaddy Dolphin [45]		Species or species habitat known to occur within area
Orcinus orca Killer Whale, Orca [46]		Species or species habitat may occur within area
Pseudorca crassidens False Killer Whale [48]		Species or species habitat likely to occur within area
Sousa chinensis Indo-Pacific Humpback Dolphin [50]		Species or species habitat known to occur within area
Stenella attenuata Spotted Dolphin, Pantropical Spotted Dolphin [51]		Species or species habitat may occur within area
Tursiops aduncus Indian Ocean Bottlenose Dolphin, Spotted Bottlenose Dolphin [68418]		Species or species habitat likely to occur within area
Tursiops truncatus s. str.  Bottlenose Dolphin [68417]		Species or species habitat may occur within area

## **Extra Information**

State and Territory Reserves	[ Resource Information ]
Name	State
Batavia	QLD
Batavia (Cape York Peninsula Aboriginal Land)	QLD
Oyala Thumotang (Cape York Peninsula Aboriginal Land)	QLD
Piccaninny Plains	QLD
Piccaninny Plains	QLD
Steve Irwin Wildlife Reserve	QLD
Yuukingga	QLD

Invasive Species		[Resource Information]
Weeds reported here are the 20 species of national sthat are considered by the States and Territories to profollowing feral animals are reported: Goat, Red Fox, Landscape Health Project, National Land and Water	oose a particularly Cat, Rabbit, Pig, \	significant threat to biodiversity. The Water Buffalo and Cane Toad. Maps from
Name	Status	Type of Presence
Birds		
Columba livia		
Rock Pigeon, Rock Dove, Domestic Pigeon [803]		Species or species habitat likely to occur within area

Birds	
Columba livia	
Rock Pigeon, Rock Dove, Domestic Pigeon [803]	Species or species habitat
	likely to occur within area
Lonchura punctulata	
Nutmeg Mannikin [399]	Species or species habitat
	likely to occur within area
Passer domesticus	
House Sparrow [405]	Species or species habitat
	likely to occur within area
Frogs	
Rhinella marina	
Cane Toad [83218]	Species or species habitat
	known to occur within area
Mammals	
Bos taurus	
Domestic Cattle [16]	Species or species habitat
	likely to occur within area
Canis lupus familiaris	
Domestic Dog [82654]	Species or species habitat
	likely to occur within area
Equus caballus	
Horse [5]	Species or species habitat
	likely to occur within area
Felis catus	
Cat, House Cat, Domestic Cat [19]	Species or species habitat
	likely to occur within area
Mus musculus	
House Mouse [120]	Species or species habitat
	likely to occur within area
Rattus rattus	
Black Rat, Ship Rat [84]	Species or species habitat
Black reat, Grilp reat [61]	likely to occur within area
	•
Sus scrofa	
Pig [6]	Species or species habitat
	likely to occur within area

Sus sciola	
Pig [6]	Species or species habitat likely to occur within area
Plants	
Acacia nilotica subsp. indica	
Prickly Acacia [6196]	Species or species habitat may occur within area

Andropogon gayanus	
Gamba Grass [66895]	Species or species habitat likely to occur within area
Parkinsonia aculeata	

1 artificorna accidata	
Parkinsonia, Jerusalem Thorn, Jelly Bean Tree, Horse	Species or species habitat
Bean [12301]	likely to occur within area

Reptiles	
Ramphotyphlops braminus	
Flowerpot Blind Snake, Brahminy Blind Snake, Cacing Besi [1258]	Species or species habitat may occur within area

Nationally Important Wetlands	[ Resource Information ]
Name	State
Archer Bay Aggregation	QLD
Archer River Aggregation	QLD
Northeast Karumba Plain Aggregation	QLD
Northern Holroyd Plain Aggregation	QLD
Port Musgrave Aggregation	QLD
Key Ecological Features (Marine)	[Resource Information]

Key Ecological Features are the parts of the marine ecosystem that are considered to be important for the biodiversity or ecosystem functioning and integrity of the Commonwealth Marine Area.

Name	Region
Gulf of Carpentaria coastal zone	North

#### Caveat

The information presented in this report has been provided by a range of data sources as acknowledged at the end of the report.

This report is designed to assist in identifying the locations of places which may be relevant in determining obligations under the Environment Protection and Biodiversity Conservation Act 1999. It holds mapped locations of World and National Heritage properties, Wetlands of International and National Importance, Commonwealth and State/Territory reserves, listed threatened, migratory and marine species and listed threatened ecological communities. Mapping of Commonwealth land is not complete at this stage. Maps have been collated from a range of sources at various resolutions.

Not all species listed under the EPBC Act have been mapped (see below) and therefore a report is a general guide only. Where available data supports mapping, the type of presence that can be determined from the data is indicated in general terms. People using this information in making a referral may need to consider the gualifications below and may need to seek and consider other information sources.

For threatened ecological communities where the distribution is well known, maps are derived from recovery plans, State vegetation maps, remote sensing imagery and other sources. Where threatened ecological community distributions are less well known, existing vegetation maps and point location data are used to produce indicative distribution maps.

Threatened, migratory and marine species distributions have been derived through a variety of methods. Where distributions are well known and if time permits, maps are derived using either thematic spatial data (i.e. vegetation, soils, geology, elevation, aspect, terrain, etc) together with point locations and described habitat; or environmental modelling (MAXENT or BIOCLIM habitat modelling) using point locations and environmental data layers.

Where very little information is available for species or large number of maps are required in a short time-frame, maps are derived either from 0.04 or 0.02 decimal degree cells; by an automated process using polygon capture techniques (static two kilometre grid cells, alpha-hull and convex hull); or captured manually or by using topographic features (national park boundaries, islands, etc). In the early stages of the distribution mapping process (1999-early 2000s) distributions were defined by degree blocks, 100K or 250K map sheets to rapidly create distribution maps. More reliable distribution mapping methods are used to update these distributions as time permits.

Only selected species covered by the following provisions of the EPBC Act have been mapped:

- migratory and
- marine

The following species and ecological communities have not been mapped and do not appear in reports produced from this database:

- threatened species listed as extinct or considered as vagrants
- some species and ecological communities that have only recently been listed
- some terrestrial species that overfly the Commonwealth marine area
- migratory species that are very widespread, vagrant, or only occur in small numbers

The following groups have been mapped, but may not cover the complete distribution of the species:

- non-threatened seabirds which have only been mapped for recorded breeding sites
- seals which have only been mapped for breeding sites near the Australian continent

Such breeding sites may be important for the protection of the Commonwealth Marine environment.

## Coordinates

 $-12.460313\ 141.662494, -12.459021\ 142.123576, -13.13597\ 142.124263, -13.133296\ 141.573573, -12.461703\ 141.574946, -12.461703\ 141.574946, -12.460313\ 141.662494$ 

# Acknowledgements

This database has been compiled from a range of data sources. The department acknowledges the following custodians who have contributed valuable data and advice:

- -Office of Environment and Heritage, New South Wales
- -Department of Environment and Primary Industries, Victoria
- -Department of Primary Industries, Parks, Water and Environment, Tasmania
- -Department of Environment, Water and Natural Resources, South Australia
- -Department of Land and Resource Management, Northern Territory
- -Department of Environmental and Heritage Protection, Queensland
- -Department of Parks and Wildlife, Western Australia
- -Environment and Planning Directorate, ACT
- -Birdlife Australia
- -Australian Bird and Bat Banding Scheme
- -Australian National Wildlife Collection
- -Natural history museums of Australia
- -Museum Victoria
- -Australian Museum
- -South Australian Museum
- -Queensland Museum
- -Online Zoological Collections of Australian Museums
- -Queensland Herbarium
- -National Herbarium of NSW
- -Royal Botanic Gardens and National Herbarium of Victoria
- -Tasmanian Herbarium
- -State Herbarium of South Australia
- -Northern Territory Herbarium
- -Western Australian Herbarium
- -Australian National Herbarium, Canberra
- -University of New England
- -Ocean Biogeographic Information System
- -Australian Government, Department of Defence
- Forestry Corporation, NSW
- -Geoscience Australia
- -CSIRO
- -Australian Tropical Herbarium, Cairns
- -eBird Australia
- -Australian Government Australian Antarctic Data Centre
- -Museum and Art Gallery of the Northern Territory
- -Australian Government National Environmental Science Program
- -Australian Institute of Marine Science
- -Reef Life Survey Australia
- -American Museum of Natural History
- -Queen Victoria Museum and Art Gallery, Inveresk, Tasmania
- -Tasmanian Museum and Art Gallery, Hobart, Tasmania
- -Other groups and individuals

The Department is extremely grateful to the many organisations and individuals who provided expert advice and information on numerous draft distributions.

Please feel free to provide feedback via the Contact Us page.